

# City of Port Moody

### Bylaw No. 3493

A Bylaw to amend the City of Port Moody Official Community Plan Bylaw, 2014, No. 2955 to allow for an increase in the number of storeys permitted on the subject property.

The Council of the City of Port Moody enacts as follows:

#### 1. Citation

1.1 This Bylaw may be cited as "City of Port Moody Official Community Plan Bylaw, 2014, No. 2955, Amendment Bylaw No. 41, 2024, No. 3493 (2524 and 2528 St. Johns Street)".

#### 2. Amendment

2.1 City of Port Moody Official Community Plan Map 11 – Evergreen Line Sub-Areas in Schedule "A" of City of Port Moody Official Community Plan Bylaw, 2014, No. 2955 is amended as indicated on Map 11 – Evergreen Line Sub-Areas Map, attached hereto as Schedule "A", and on Detail Map attached hereto as Schedule "B", to change the proposed number of storeys for the following properties from six storeys up to a maximum of eight storeys:

LOT B DISTRICT LOT 210 GROUP 1 NEW WESTMINSTER DISTRICT REFERENCE PLAN 78768
PID: 011-816-635

LOT "H" DISTRICT LOT 201 GROUP 1 NEW WESTMINSTER DISTRICT PLAN 20413
PID: 008-798-940

#### Attachments and Schedules

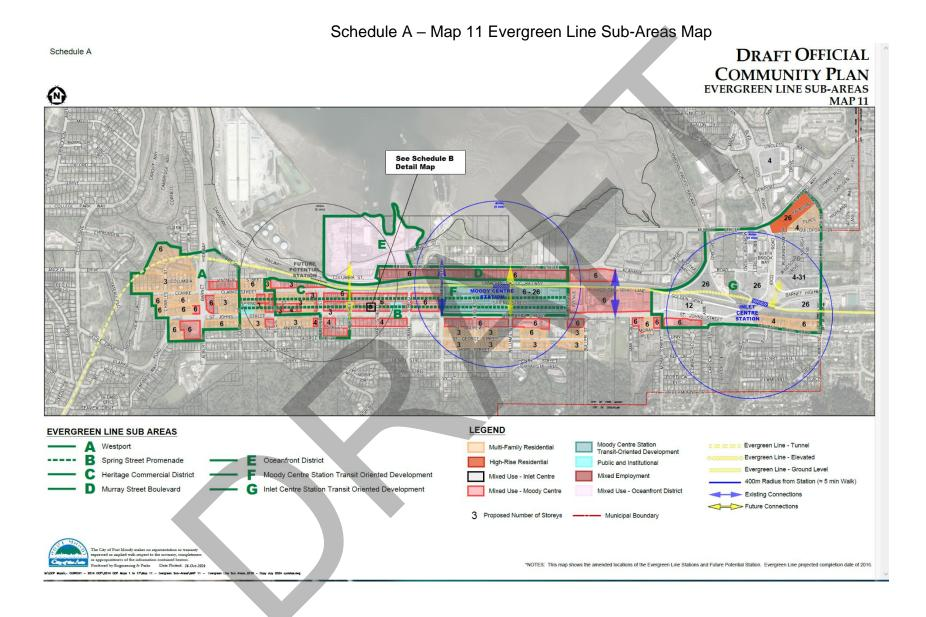
- 3.1 The following schedules are attached to and form part of this Bylaw:
  - Schedule A Map 11 Evergreen Line Sub-Areas Map.
  - Schedule B Detail Map.

# 4. Severability

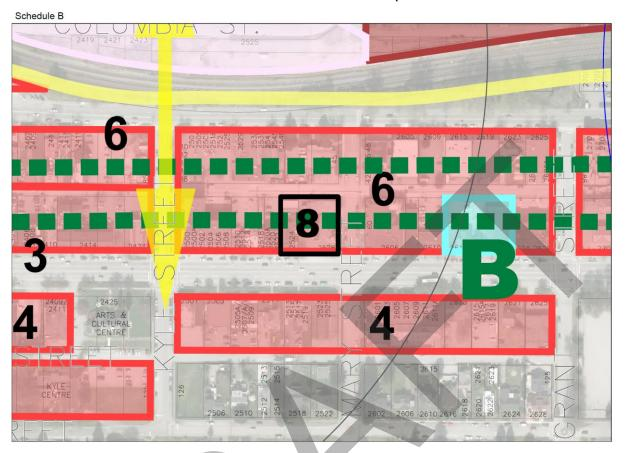
4.1 If a portion of this Bylaw is found invalid by a court, it will be severed, and the remainder of the Bylaw will remain in effect.

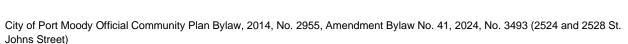
EDMS#641354

Read a first time this day of, 2024.	
Read a second time this day of, 2024.	
Read a third time this day of, 2024.	
<b>Adopted</b> this day of, 2024.	
M. Lahti	S. Lam
Mayor	City Clerk
I hereby certify that the above is a true copy of Bylaw No. 3493 of the City of Port Moody.	
S. Lam	
City Clerk	



## Schedule B - Detail Map





EDMS#641354