

City of Port Moody

Bylaw No. 3407

A Bylaw to amend City of Port Moody Zoning Bylaw, 2018, No. 2937 to facilitate the rezoning of the properties in the Coronation Park neighbourhood from Single Detached Residential (RS1) to Comprehensive Development Zone 89 (CD89).

The Council of the City of Port Moody enacts as follows:

- 1. Citation
 - 1.1 This Bylaw may be cited as "City of Port Moody Zoning Bylaw, 2018, No. 2937, Amendment Bylaw No. 79, 2023, No. 3407 (Coronation Park) (CD89)".

2. Amendments

2.1 City of Port Moody Zoning Bylaw, 2018, No. 2937 is amended by rezoning the following lands from Single Detached Residential (RS1) to Comprehensive Development Zone 89 (CD89):

PID	Legal Description	
009-893-351	LOT 1 BLOCK "D" DISTRICT LOT 233 GROUP 1 NEW WESTMINSTER DISTRICT PLAN 13859	
009-893-377	LOT 2 BLOCK "D" DISTRICT LOT 233 GROUP 1 NEW WESTMINSTER DISTRICT PLAN 13859	
009-893-385	LOT 3 BLOCK "D" DISTRICT LOT 233 GROUP 1 NEW WESTMINSTER DISTRICT PLAN 13859	
009-893-415	LOT 4 BLOCK "D" DISTRICT LOT 233 GROUP 1 NEW WESTMINSTER DISTRICT PLAN 13859	
009-893-423	LOT 5 BLOCK "D" DISTRICT LOT 233 GROUP 1 NEW WESTMINSTER DISTRICT PLAN 13859	
002-135-299	LOT 6 BLOCK "D" DISTRICT LOT 233 GROUP 1 NEW WESTMINSTER DISTRICT PLAN 13859	
009-864-296	LOT 9 BLOCK "D" DISTRICT LOT 233 GROUP 1 NEW WESTMINSTER DISTRICT PLAN 13859	
009-864-253	LOT 8 BLOCK "D" DISTRICT LOT 233 GROUP 1 NEW WESTMINSTER DISTRICT PLAN 13859	
001-754-904	LOT 7 BLOCK "D" DISTRICT LOT 233 GROUP 1 NEW WESTMINSTER DISTRICT PLAN 13859	
007-327-846	LOT 10 BLOCK "D" DISTRICT LOT 233 GROUP 1 NEW WESTMINSTER DISTRICT PLAN 13859	
001-528-718	LOT 5 BLOCK "C" DISTRICT LOT 233 GROUP 1 NEW WESTMINSTER DISTRICT PLAN 13859	

009-893-253	LOT 6 BLOCK "C" DISTRICT LOT 233 GROUP 1 NEW WESTMINSTER DISTRICT PLAN 13859		
009-263-217	LOT 12 DISTRICT LOT 233 GROUP 1 NEW WESTMINSTER DISTRICT PLAN 23726		
003-986-080	LOT 8 BLOCK "C" DISTRICT LOT 233 GROUP 1 NEW WESTMINSTER DISTRICT PLAN 13859		
009-893-300	LOT 9 EXCEPT: PART SUBDIVIDED BY PLAN 23726; BLOCK "C" DISTRICT LOT 233 GROUP 1 NEW WESTMINSTER DISTRICT PLAN 13859		
007-794-622	LOT 10 BLOCK "E" DISTRICT LOT 233 GROUP 1 NEW WESTMINSTER DISTRICT PLAN 13859		
001-437-054	LOT 9 BLOCK "E" DISTRICT LOT 233 GROUP 1 NEW WESTMINSTER DISTRICT PLAN 13859		
009-864-385	LOT 12 BLOCK "E" DISTRICT LOT 233 GROUP 1 NEW WESTMINSTER DISTRICT PLAN 13859		
000-557-129	LOT 8 BLOCK "E", DISTRICT LOT 233 GROUP 1 NEW WESTMINSTER DISTRICT PLAN 13859		
009-864-351	LOT 6 BLOCK "E" DISTRICT LOT 233 GROUP 1 NEW WESTMINSTER DISTRICT PLAN 13859		
003-785-831	LOT 7 BLOCK "E" DISTRICT LOT 233 GROUP 1 NEW WESTMINSTER DISTRICT PLAN 13859		
009-864-377	LOT 11 BLOCK "E" DISTRICT LOT 233 GROUP 1 NEW WESTMINSTER DISTRICT PLAN 13859		
009-864-300	LOT 2 BLOCK "E" DISTRICT LOT 233 GROUP 1 NEW WESTMINSTER DISTRICT PLAN 13859		
004-886-721	LOT 1 BLOCK "E" DISTRICT LOT 233 GROUP 1 NEW WESTMINSTER DISTRICT PLAN 13859		
009-864-326	LOT 3 BLOCK "E" DISTRICT LOT 233 GROUP 1 NEW WESTMINSTER DISTRICT PLAN 13859		
003-707-415	LOT 4 BLOCK "E" DISTRICT LOT 233 GROUP 1 NEW WESTMINSTER DISTRICT PLAN 13859		
004-966-775	LOT 5 BLOCK "E" DISTRICT LOT 233 GROUP 1 NEW WESTMINSTER DISTRICT PLAN 13859		
000-702-480	LOT 1 BLOCK C DISTRICT LOT 233 GROUP 1 NEW WESTMINSTER DISTRICT PLAN 13859		
009-893-181	LOT 2 BLOCK "C" DISTRICT LOT 233 GROUP 1 NEW WESTMINSTER DISTRICT PLAN 13859		
009-893-211	LOT 3 BLOCK "C" DISTRICT LOT 233 GROUP 1 NEW WESTMINSTER DISTRICT PLAN 13859		
002-259-869	LOT 11 BLOCK "C" DISTRICT LOT 233 GROUP 1 NEW WESTMINSTER DISTRICT PLAN 13859		
009-893-229	LOT 4 BLOCK "C" DISTRICT LOT 233 GROUP 1 NEW WESTMINSTER DISTRICT PLAN 13859		
007-442-254	LOT 17 BLOCK "A" DISTRICT LOT 233 GROUP 1 NEW WESTMINSTER DISTRICT PLAN 13859		
009-892-885	LOT 4 BLOCK "A" DISTRICT LOT 233 GROUP 1 NEW WESTMINSTER DISTRICT PLAN 13859		

	LOT 20 BLOCK "A" DISTRICT LOT 233 GROUP 1 NEW WESTMINSTER
009-893-113	DISTRICT PLAN 13859
	LOT 19 BLOCK "A" DISTRICT LOT 233 GROUP 1 NEW WESTMINSTER
009-893-105	DISTRICT PLAN 13859
	LOT 1 BLOCK "A" DISTRICT LOT 233 GROUP 1 NEW WESTMINSTER
009-892-818	DISTRICT PLAN 13859
009-892-818	
	LOT 3 BLOCK "A" DISTRICT LOT 233 GROUP 1 NEW WESTMINSTER
002-360-896	DISTRICT PLAN 13859
	LOT 18 BLOCK "A" DISTRICT LOT 233 GROUP 1 NEW WESTMINSTER
005-549-213	DISTRICT PLAN 13859
	LOT 2 BLOCK "A" DISTRICT LOT 233 GROUP 1 NEW WESTMINSTER
009-892-842	DISTRICT PLAN 13859
	LOT 15 BLOCK "A" DISTRICT LOT 233 GROUP 1 NEW WESTMINSTER
009-893-059	DISTRICT PLAN 13859
	LOT 16 BLOCK "A" DISTRICT LOT 233 GROUP 1 NEW WESTMINSTER
009-893-075	DISTRICT PLAN 13859
	LOT "A" DISTRICT LOT 233 GROUP 1 NEW WESTMINSTER DISTRICT
010-273-603	PLAN 16957
	LOT 1 DISTRICT LOT 233 GROUP 1 NEW WESTMINSTER DISTRICT
018-719-708	LMP16345
	LOT 2 DISTRICT LOT 233 GROUP 1 NEW WESTMINSTER DISTRICT
018-719-716	PLAN LMP16345
	LOT 3 DISTRICT LOT 233 GROUP 1 NEW WESTMINSTER DISTRICT
018-719-724	PLAN LMP16345
	LOT 9 BLOCK "A" DISTRICT LOT 233 GROUP 1 NEW WESTMINSTER
009-892-907	DISTRICT PLAN 13859
	LOT 2 DISTRICT LOT 233 GROUP 1 NEW WESTMINSTER DISTRICT
018-566-588	PLAN LMP13602
	LOT 14 BLOCK "A" DISTRICT LOT 233 GROUP 1 NEW WESTMINSTER
009-893-032	DISTRICT PLAN 13859
	LOT 13 EXCEPT: PARCEL "A" (EXPLANATORY PLAN 28892); BLOCK
	"A" DISTRICT LOT 233 GROUP 1 NEW WESTMINSTER DISTRICT
009-893-008	PLAN 13859
	PARCEL "A" (EXPLANATORY PLAN 28892) LOTS 12 AND 13 BLOCK
	"A" DISTRICT LOT 233 GROUP 1 NEW WESTMINSTER DISTRICT
007-614-888	PLAN 13859
000 006 074	LOT 10 BLOCK "A" DISTRICT LOT 233 GROUP 1 NEW WESTMINSTER
009-826-271	DISTRICT PLAN 13859
000 000 004	LOT 11 BLOCK "A" DISTRICT LOT 233 GROUP 1 NEW WESTMINSTER
009-892-931	DISTRICT PLAN 13859
	LOT 4 BLOCK "B" DISTRICT LOT 233 GROUP 1 NEW WESTMINSTER
001-808-044	DISTRICT PLAN 13859
	LOT 5 BLOCK "B" DISTRICT LOT 233 GROUP 1 NEW WESTMINSTER
009-893-148	DISTRICT PLAN 13859
	LOT 6 BLOCK "B" DISTRICT LOT 233 GROUP 1 NEW WESTMINSTER
002-181-614	DISTRICT PLAN 13859
	LOT 3 BLOCK "B" DISTRICT LOT 233 GROUP 1 NEW WESTMINSTER
001-984-250	DISTRICT PLAN 13859
	LOT 99 DISTRICT LOT 233 GROUP 1 NEW WESTMINSTER DISTRICT
007-581-785	PLAN 44673
	PLAN 440/3

as shown on the location map in Schedule A attached to and forming part of this Bylaw.

2.2 Bylaw No. 2937 is further amended by adding the following section CD89 to Schedule D:

"CD89. Comprehensive Development Zone 89 (CD89)

CD89.1 Intent

The intent of this zone is to facilitate the phased development of a high density mixed-use transit-oriented project in the Coronation Park neighbourhood.

CD89.2 <u>Definitions</u>

For the purposes of the CD89 zone only, the following definitions will apply:

"IN-SUITE STORAGE SPACE" means Floor Area within or Accessory to a Dwelling Unit, used to store personal items such as recreation equipment, tires, barbecues, suitcases, and miscellaneous household articles, but does not include Floor Area for clothes closets, linen closets, or kitchen or bathroom cupboards.

"RESIDENTIAL SALES CENTRE" means a temporary Building used for the marketing of residential development.

CD89.3 <u>Uses</u>

The following uses are permitted in the CD89 zone, with the location of the uses as indicated in Schedule B:

Principal Uses:

- 1) Assembly
- 2) Civic
- 3) Commercial Artist Studio Type A
- 4) Commercial Child Care
- 5) Commercial Licensee Retail Store
- 6) Commercial Liquor Primary Establishment
- 7) Commercial Office
- 8) Commercial Personal Service

- 9) Commercial Restaurant
- 10) Commercial Retail
- 11) Commercial Retail Food Service
- 12) Common Amenity Space
- 13) Community Care
- 14) Multi-Residential
- 15) Residential Sales Centre

Secondary Use:

1) Home Occupation – Type A

CD89.4 <u>Densities</u>

4.1 The densities permitted in the CD89 zone are as follows:

Uses	Minimum Floor Area (m²)	Maximum Floor Area (m²)
Civic	186	N/A
Commercial – Child Care	883	N/A
Commercial – Office	2,717	7,500
Commercial – All Other	6,180	10,000
Commercial – Combined Total	9,780	17,500
Common Amenity Space	5,903	N/A
Multi-Residential	N/A	194,276

4.2 The distribution of the Multi-Residential Floor Area by phase of development shall be as follows:

Phase	Maximum Floor Area (m ²)
A	42,054
В	67,410
С	37,505
D	47,307
Total	194,276

4.3 Notwithstanding 4.2, up to 5% of the permitted Multi-Residential Floor Area in a phase may be transferred to another phase.

- 4.4 A minimum of 101 units and 7,781 m² of the Multi-Residential Floor Area shall be for purpose-built rental Dwelling Units.
- 4.5 A minimum of 209 m² of the commercial Floor Area shall be in Building B-7, as shown in Schedule C.
- 4.6 For the purposes of Floor Area calculation, In-Suite Storage Space to a maximum of 2.8 m² space per Dwelling Unit may be excluded from the calculation provided that:
 - storage space may be located in a single room, not exceeding 2.8 m² (if storage spaces exceed 2.8 m², the total area will be included in the calculation of Floor Area);
 - must be full floor-to-ceiling height (minimum of 2.1 m) and have a minimum clear horizontal dimension of 1.2 m in all directions and a maximum horizontal dimension of 1.8 m;
 - the storage space cannot be part of or adjunct to any other closet in the unit and must be accessed from a common area or hallway within the Dwelling Unit; and
 - the storage space must not contain windows.
- 4.7 For the purposes of Floor Area calculation, corridors, elevator shafts, foyers, hallways, landings, Mezzanines, staircases and stairwells used to directly access Common Amenity Space shall be excluded from the calculation.
- 4.8 For the purposes of Floor Area calculation, any portion of Floor Area open to below which is used exclusively for Natural Ventilation shall be excluded from the calculation up to a maximum of 1% of the Floor Area.
- 4.9 For the purposes of Floor Area calculation, any lobby Floor Area in a Multi-Residential Building in excess of 100 m² shall be excluded from the calculation.

CD89.5 Residential Unit Mix

- 5.1 For the overall development covered by the CD89 zone, the mix of Dwelling Unit sizes shall include a minimum of 30% two-bedroom units and a minimum of 12% three or more bedroom units.
- 5.2 The Dwelling Unit mix may vary for each Multi-Residential Building and for each phase of development.

CD89.6 Building Siting and Separation

- 6.1 The siting of Buildings and the separation between Buildings shall be in general conformity with Schedule C.
- 6.2 The minimum separation required between Multi-Residential Buildings on the site is 15 m.
- 6.3 Notwithstanding 6.2, the minimum separation required between Multi-Residential Building 3 and Multi-Residential Building 4 is 14 m.
- 6.4 The minimum separation required between Building 2 and the Office Building on the site is 12 m.
- 6.5 The separation between Buildings is measured from Building face to Building face.

CD89.7 Building Heights

7.1 Buildings shall not exceed the number of Storeys indicated in Schedule C.

CD89.8 Rooftop Common Amenity Structures

- 8.1 Common Amenity Structures on the rooftops of Buildings shall not count as a Storey.
- 8.2 Common Amenity Structures (including both enclosed and unenclosed) on the rooftops of Buildings and all other structures on the rooftops of Buildings shall be limited to a combined total of no more than 40% of the Floor Area of the Storey below.
- 8.3 Common Amenity Structures on the rooftops of Buildings shall be limited to a maximum of 4.3 m in height.

CD89.9 Parking, Loading, and Bicycle Parking

The provision of parking, loading and bicycle parking for Buildings in the CD89 zone shall comply with the applicable regulations in section 6 of the Zoning Bylaw except where amended by the following regulations in conjunction with transportation demand management measures.

Type of Use	Parking Required
Multi-Residential	0.5 spaces per studio
	0.85 spaces per one-bedroom unit
	1.25 spaces per two-bedroom unit
	2.0 spaces per three-bedroom or more unit
	0.2 visitor spaces per Dwelling Unit for the first 100 units and 0.1 visitor spaces for each additional unit
All Other Uses	1 space per 44m ² of Floor Area

Parking Spaces for Buildings shall be provided in accordance with the following requirements:

3. Schedules

- 3.1 The following schedules are attached to and form part of this Bylaw:
 - Schedule A Location Map
 - Schedule B Land Use Locations
 - Schedule C Building Siting, Heights and Phasing

4. Severability

4.1 If a portion of this Bylaw is found invalid by a court, it will be severed and the remainder of the Bylaw will remain in effect.

Read a first time this <u>23rd</u> day of <u>May</u>, 2023.

Read a second time this ____ day of _____, 2023.

Public Hearing held this ____ day of _____, 2023.

Read a third time this _____ day of _____, 2023.

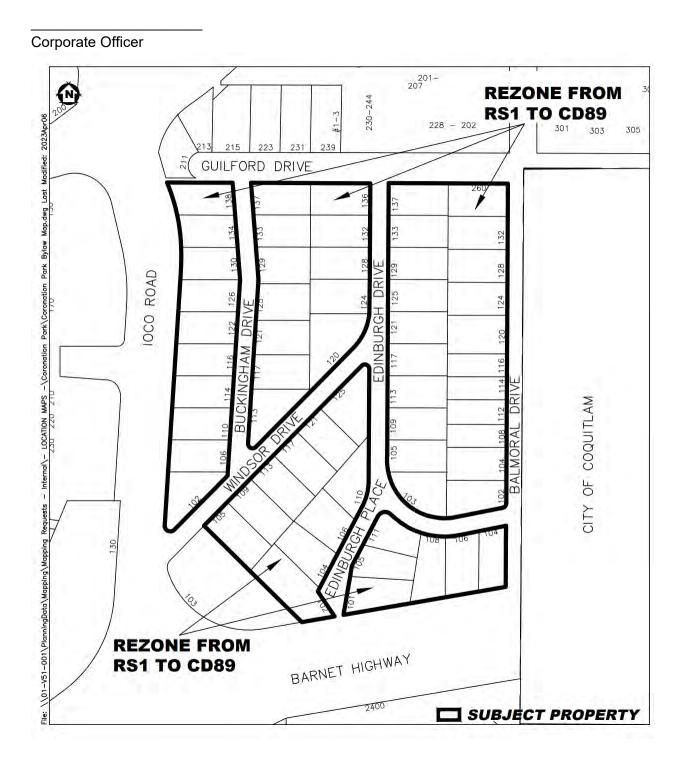
Adopted this _____ day of _____, 2023.

Megan Lahti Mayor Stephanie Lam City Clerk I hereby certify that the above is a true copy of Bylaw No. 3407 of the City of Port Moody.

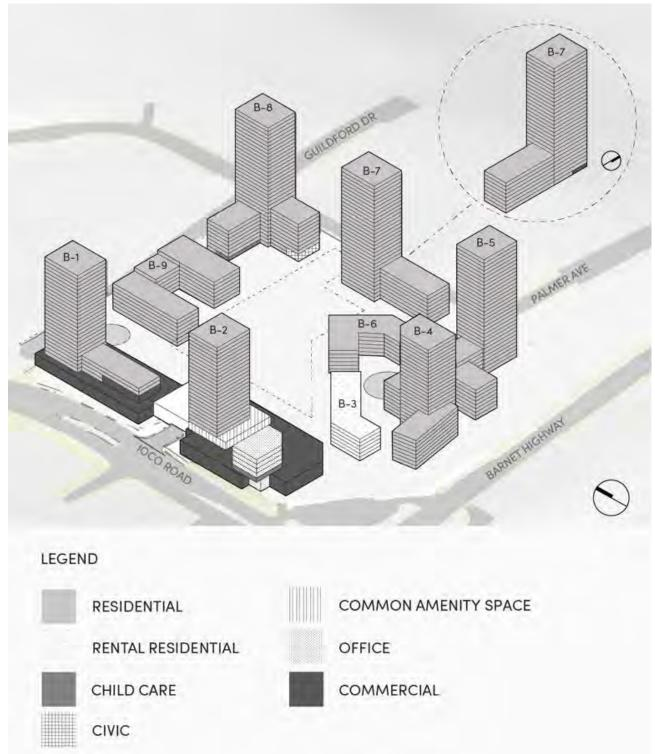
Stephanie Lam City Clerk

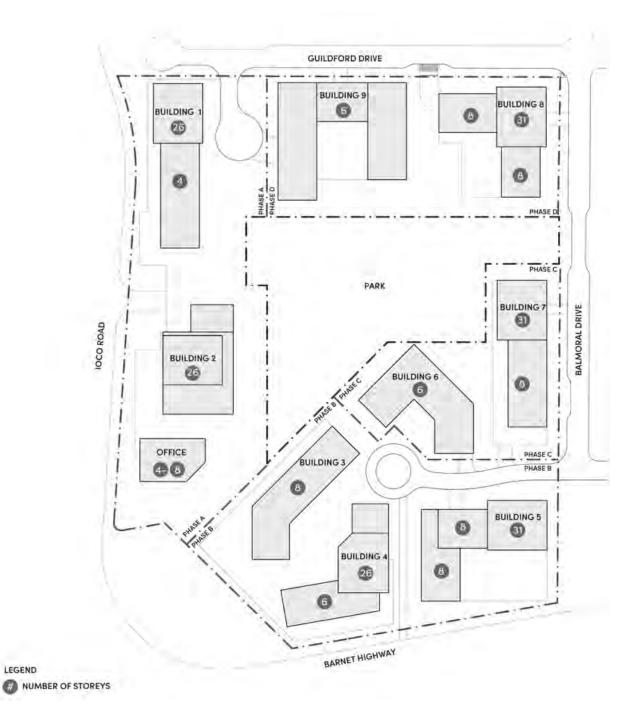
Schedule A – Location Map

This is a certified true copy of the map referred to in section 2 of City of Port Moody Zoning Bylaw, 2018, No. 2937, Amendment Bylaw No. 79, 2023, No. 3407 (Coronation Park) (CD89).



Schedule B – Land Use Locations





Schedule C - Building Siting, Heights and Phasing